# SLIBO-Net: Floorplan Reconstruction via Slicing Box Representation with Local Geometry Regularization Supplemental Material

Jheng-Wei Su<sup>1</sup>, Kuei-Yu Tung<sup>1</sup>, Chi-Han Peng<sup>2</sup>, Peter Wonka<sup>3</sup>, Hung-Kuo Chu<sup>1,†</sup> <sup>1</sup>National Tsing Hua University <sup>2</sup>National Yang Ming Chiao Tung University <sup>3</sup>King Abdullah University of Science and Technology

<sup>†</sup>Correspondence: hkchu@cs.nthu.edu.tw

## 1 Implementation details of competing methods

We compare our method with four competing methods in Table 1 of the main paper. Below, we provide more details about how we obtain the scores on Structured3D [6] for each method.

- **Floor-SP** [1] extracts geometry primitives from density maps using deep neural networks and optimizes the floorplan graph structure with room-wise coordinate descent. We use the evaluation score reported by [5].
- **MonteFloor** [3] applies MCTS to select room proposals that maximize an objective function combining the density map predicted by a deep network and regularization terms on the room shapes. We also use the score reported by [5].
- **HEAT** [2] is an end-to-end network that reconstructs structured floorplans from satellite or density images, using two shared-weights transformers that learn from image-level and geometric features separately. We evaluate their official pre-trained model and report the score.
- **RoomFormer** [5] is a transformer architecture that generates polygons of multiple rooms from a density map in parallel, without hand-crafted intermediate stages. We also evaluate their official pre-trained model and report the score.

## 2 Comparison on a real-world dataset.

Unlike synthetic datasets, real-world depth scanning often produces noisy and artifact-ridden meshes, which lead to projected density maps with more irregular sparsity patterns in many regions. In addition, real-world architectures have walls with varying thicknesses, which increases the difficulty for floorplan reconstruction. To address this challenge, we introduce a novel real-world dataset, **Gibsonlayout**, derived from the Gibson Environment Dataset [4]. It contains 1440 floors, of which we exclude 493 outdoor scenes or construction sites and use the remaining 947 ones. We label the layouts by starting from the panorama in each room and then aggregating all room layouts using the ground truth camera poses from the original Gibson Environment Dataset. As a result, we were able to obtain the floorplan for each floor. We split the full dataset into 599 training samples, 93 validation samples, and 255 test samples. The **Gibsonlayout** will be available online<sup>1</sup>.

### Implementation details of competing methods.

• **HEAT** [2]. In order to compare with HEAT [2] on the Gibsonlayout dataset, we followed the same procedure used on the Structured3D [6] dataset to obtain the density and normal

#### 37th Conference on Neural Information Processing Systems (NeurIPS 2023).

<sup>&</sup>lt;sup>1</sup>https://ericsujw.github.io/SLIBO-Net/

Table 1: Quantitative comparison of floorplan reconstruction on Gibsonlayout dataset. The best results are in bold font.

Method	Room↑			Corner↑			Angle↑			Delta↓		
	Prec.	Rec.	F1	Prec.	Rec.	F1	Prec.	Rec.	F1	Prec.	Rec.	F1
HEAT [2]	0.755	0.711	0.733	0.626	0.584	0.605	0.522	0.491	0.506	0.105	0.094	0.099
RoomFormer [5]	0.717	0.601	0.654	0.584	0.415	0.485	0.414	0.288	0.339	0.17	0.127	0.145
Ours	0.857	0.837	0.847	0.638	0.614	0.626	0.607	0.582	0.594	0.032	0.032	0.032

Table 2: Quantitative comparison of floorplan reconstruction on Gibsonlayout dataset with real-scale measurements (0.1m). The best results are in **bold** font.

Method	Room↑			Corner@ $0.1$ $\uparrow$			Angle $@0.1 \uparrow$			Delta@0.1↓		
	Prec.	Rec.	F1	Prec.	Rec.	F1	Prec.	Rec.	F1	Prec.	Rec.	F1
HEAT [2]	0.755	0.711	0.733	0.31	0.293	0.301	0.266	0.252	0.259	0.044	0.041	0.042
RoomFormer [5]	0.717	0.601	0.654	0.282	0.199	0.233	0.229	0.156	0.186	0.053	0.043	0.048
Ours	0.857	0.837	0.847	0.411	0.393	0.401	0.401	0.383	0.392	0.01	0.009	0.009

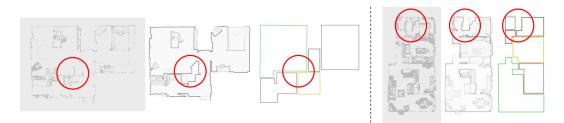


Figure 1: **Illustration of irregular boundaries.** The significant disparity between the irregular boundaries found in the meshes and density maps compared to the ground truth layouts can result in networks making implausible corner predictions. From left to right, we visualize 3D mesh, density map and ground truth layout.

maps. Additionally, we adjusted the floorplans into planar graphs using the pre-processing code provided by HEAT [2]. For training HEAT [2], we utilized their officially released code and default settings on the Structured3D [6] floorplans, with a batch size of 8.

• **RoomFormer** [5]. In order to conduct a comparison with RoomFormer [5], we deploy the same method used on the Structured3D [6] dataset to generate the density maps and ground truth. For training their official network, we utilize the default settings same as in Structured3D [6] with a batch size of 5. However, we make two adaptations specific to the Gibsonlayout dataset: the maximum polygon number is set to 40, and the maximum queries number is set to 2800. These adjustments account for the fact that the Gibsonlayout dataset has at most 35 rooms per floorplan and 68 corners per room.

**Quantitative comparisons.** As shown in Table 1, our SLIBO-Net outperforms all the baselines in all the metrics. Compared to HEAT [2], our model significantly improves the F1 score of Room by 11.4%, Corner by 2.1%, Angle by 8.8%, and Delta by 6.7% on the pixel-level measurements. Moreover, our model achieves the best performance on the real-scale measurements as well, as shown in Table 2. Compared to HEAT [2], our model significantly improves the F1 score of Corner by 10%, Angle by 13.3%, and Delta by 3.3% on the real-scale measurements.

Compared to the scores of Structured3D reported in the main paper, the scores of Gibsonlayout drop significantly across all the methods. We argue that this performance drop is caused by the real-world depth scanning, which could produce lots of artifacts and irregular boundaries in density maps (see Figure 1). These kinds of irregular boundaries are very different from the ground truth layouts, and thus pose a new reconstruction difficulty. We found that the corner-based methods, e.g., HEAT and RoomFormer, fail to reconstruct the correct floorplans and are easily affected by the irregular boundaries of density maps. However, our method is able to reconstruct reasonable layouts due to

our cell complex regularization and slicing box representation, which help us reconstruct floorplans without being affected by the irregular boundaries.

## **3** Visualization of floorplan reconstruction

We show more visual results and compare them with other competing methods on Structured3D (Figure 2) and Gibsonlayout (Figure 3). The results are presented in the following order: 3D point cloud or 3D mesh, density map, HEAT [2], RoomFormer [5], and our SLIBO-Net.

#### References

- [1] Jiacheng Chen, Chen Liu, Jiaye Wu, and Yasutaka Furukawa. Floor-sp: Inverse cad for floorplans by sequential room-wise shortest path. In *The IEEE International Conference on Computer Vision (ICCV)*, 2019.
- [2] Jiacheng Chen, Yiming Qian, and Yasutaka Furukawa. Heat: Holistic edge attention transformer for structured reconstruction. In *Proceedings of the IEEE/CVF Conference on Computer Vision and Pattern Recognition (CVPR)*, pages 3866–3875, June 2022.
- [3] Sinisa Stekovic, Mahdi Rad, Friedrich Fraundorfer, and Vincent Lepetit. MonteFloor: Extending MCTS for Reconstructing Accurate Large-Scale Floor Plans. In *International Conference on Computer Vision* (*ICCV 2021*), Proceedings of the IEEE/CVF International Conference on Computer Vision (ICCV, pages 16034–16043, Online, Canada, October 2021. URL https://hal.science/hal-03482218.
- [4] Fei Xia, Amir R. Zamir, Zhiyang He, Alexander Sax, Jitendra Malik, and Silvio Savarese. Gibson env: Real-world perception for embodied agents. In *Proceedings of the IEEE Conference on Computer Vision* and Pattern Recognition (CVPR), June 2018.
- [5] Yuanwen Yue, Theodora Kontogianni, Konrad Schindler, and Francis Engelmann. Connecting the Dots: Floorplan Reconstruction Using Two-Level Queries. In *IEEE/CVF Conference on Computer Vision and Pattern Recognition (CVPR)*, 2023.
- [6] Jia Zheng, Junfei Zhang, Jing Li, Rui Tang, Shenghua Gao, and Zihan Zhou. Structured3d: A large photo-realistic dataset for structured 3d modeling. In *Proceedings of The European Conference on Computer Vision (ECCV)*, 2020.



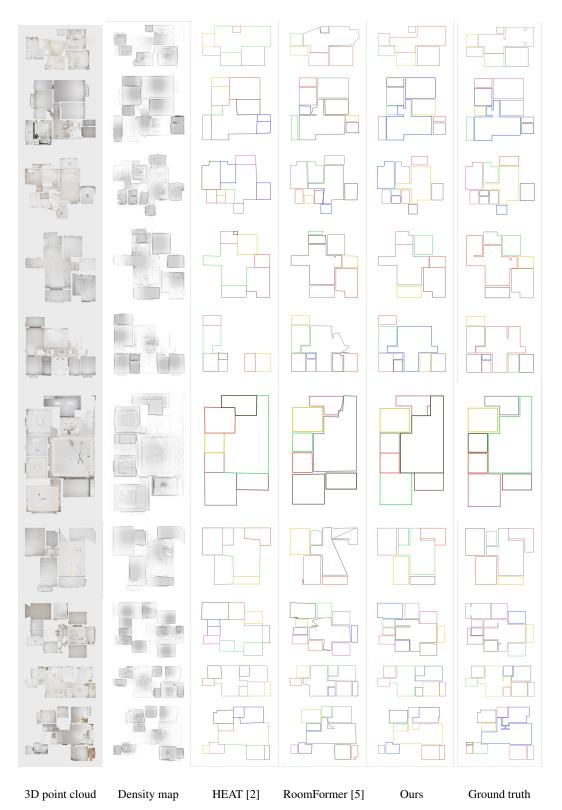


Figure 2: Qualitative evaluations on Structured3D [6]. Visual comparisons with competing methods.



3D mesh

Density map

HEAT [2]

RoomFormer [5]

Ground truth

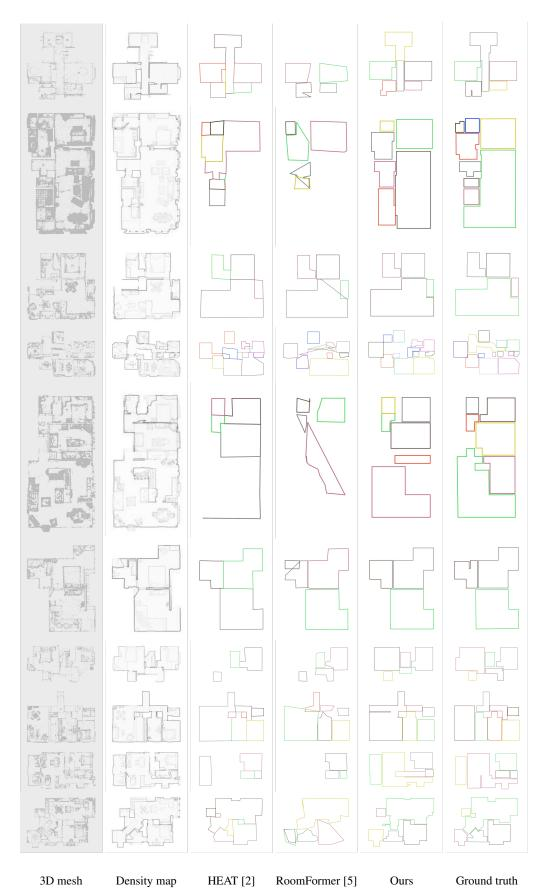


Figure 3: Qualitative evaluations on Gibsonlayout. Visual comparisons with competing methods.